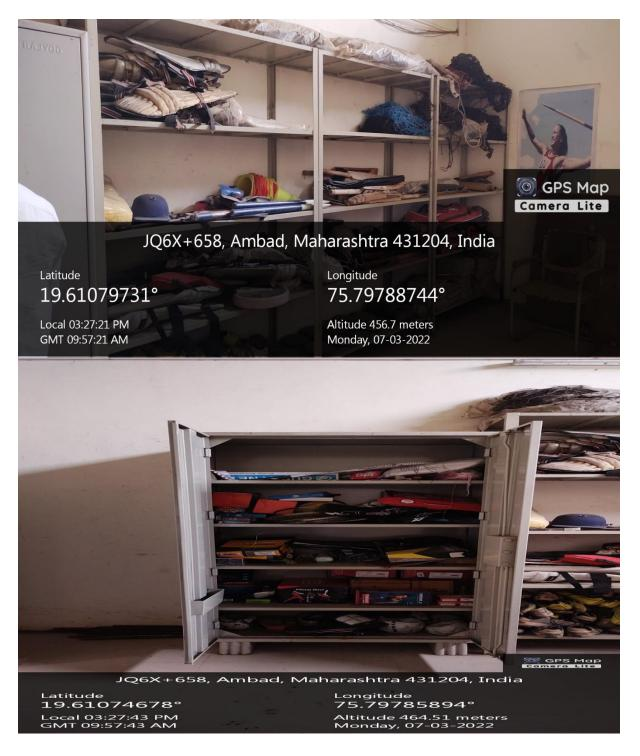




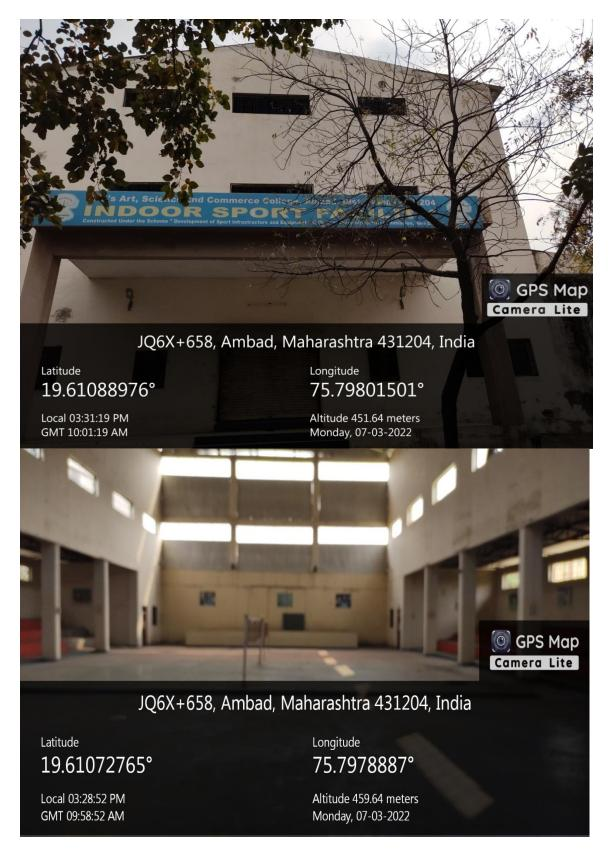
Sports accessories




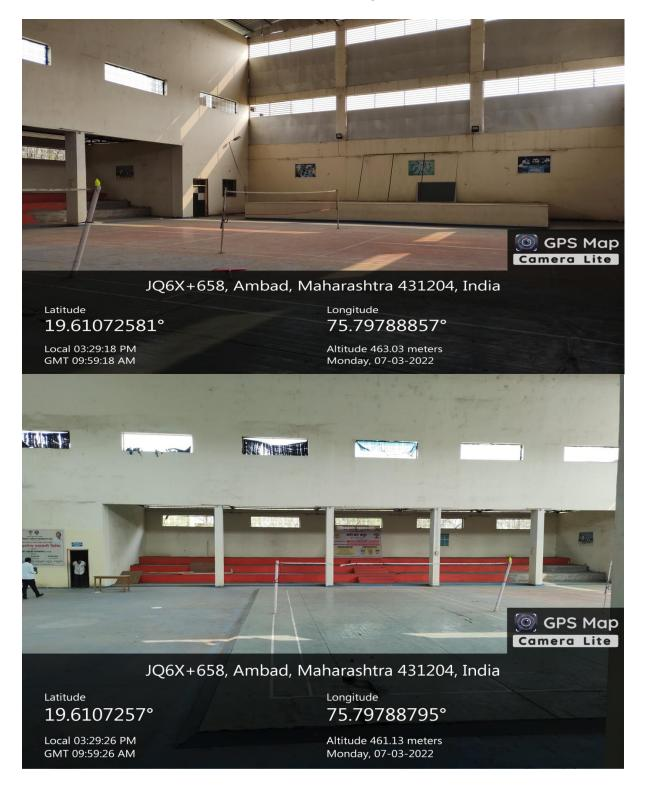





Indoor hall (Badminton court)









Shooting range hall



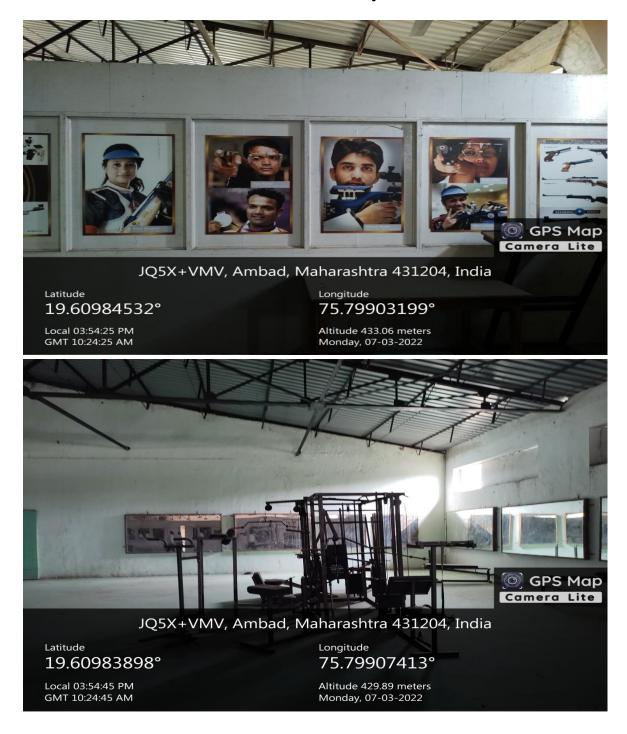


Local 03:53:01 PM GMT 10:23:01 AM

Altitude 441.54 meters Monday, 07-03-2022









JQ5X+VMV, Ambad, Maharashtra 431204, India

Latitude 19.61014754°

Local 12:49:57 PM GMT 07:19:57 AM Longitude 75.79910752°

Altitude 431.54 meters Thursday, 10-03-2022



JQ6X+7FR, Ambad, Maharashtra 431204, India

Latitude 19.6101849°

Local 12:48:40 PM GMT 07:18:40 AM Longitude 75.79861393°

Altitude 433.71 meters Thursday, 10-03-2022



JQ6X+7FR, Ambad, Maharashtra 431204, India

Latitude 19.61095978°

Local 12:54:53 PM GMT 07:24:53 AM Longitude 75.79856548°

Altitude 431.03 meters Thursday, 10-03-2022



JQ6X+7FR, Ambad, Maharashtra 431204, India

Latitude 19.61088732°

Local 12:52:01 PM GMT 07:22:01 AM Longitude 75.7991984°

Altitude 434.5 meters Thursday, 10-03-2022



JQ5X+VMV, Ambad, Maharashtra 431204, India

Latitude 19.61014687°

Local 12:49:52 PM GMT 07:19:52 AM Longitude 75.79910876°

Altitude 431.98 meters Thursday, 10-03-2022



JQ6X+7FR, Ambad, Maharashtra 431204, India

Latitude 19.61028583°

Local 12:49:11 PM GMT 07:19:11 AM Longitude 75.79875818°

Altitude 440.59 meters Thursday, 10-03-2022